

Coastal Texas Protection and Restoration Feasibility Study Final Feasibility Report

Appendix D – Annex 21:

Map Book - South Padre Island

August 2021

(This page left intentionally blank.)


Private Beach \odot Access Approximate - Mean Low Tide Line Approximate Ling of Vegetation Beach Nourishment Public Beach Access Temporary Staging Area Permanent Easement Temporary Work Area Easement Reach 3 Reach 4 Reach 5







Coastal Texas Protection and




Private Beach \odot Access Approximate - Mean Low Tide Line Approximate Ling of Vegetation Beach Nourishment Public Beach Access Temporary Staging Area Permanent Easement Temporary Work Area Easement Reach 3 Reach 4 Reach 5







Coastal Texas Protection and



Private Beach \odot Access Approximate - Mean Low Tide Line Approximate Ling of Vegetation Beach Nourishment Public Beach Access Temporary Staging Area Permanent Easement Temporary Work Area Easement





















Coastal Texas Protection and Restoration Feasibility Study




DATUM: NAD 1983 PROJECTION: STATE PLANE ZONE: TX-S 4205

Page 4 of 18









Restoration Feasibility Study

DATUM: NAD 1983 PROJECTION: STATE PLANE ZONE: TX-S 4205

2 September 2020

5 of 18 Page








 \bigcirc



















ZONE: TX-S 4205

Page 7 of 18










Private Beach \odot Access Approximate - Mean Low Tide Line Approximate Ling of Vegetation Beach Nourishment Public Beach Access Temporary Staging Area Permanent Easement Temporary Work Area Easement Reach 3 Reach 4 Reach 5








Coastal Texas Protection and





Private Beach \odot Access Approximate - Mean Low Tide Line Approximate Ling of Vegetation Beach Nourishment Public Beach Access Temporary Staging Area Permanent Easement Temporary Work Area Easement Reach 3

Reach 4 Reach 5







Coastal Texas Protection and Restoration Feasibility Study





DATUM: NAD 1983 PROJECTION: STATE PLANE ZONE: TX-S 4205 200

400 — Feet

2 September 2020

Page 10 of 18

Private Beach \odot Access Approximate - Mean Low Tide Line Approximate Ling of Vegetation Beach Nourishment Public Beach Access Temporary Staging Area Permanent Easement Temporary Work Area Easement Reach 3 Reach 4 Reach 5





Ĭ. . I

Coastal Texas Protection and Restoration Feasibility Study





DATUM: NAD 1983 PROJECTION: STATE PLANE ZONE: TX-S 4205

2 September 2020

Page 11 of 18










Coastal Texas Protection and Restoration Feasibility Study



DATUM: NAD 1983 PROJECTION: STATE PLANE ZONE: TX-S 4205

2 September 2020

Page 12 of 18

Private Beach \odot Access Approximate - Mean Low Tide Line Approximate Ling of Vegetation Beach Nourishment Public Beach Access Temporary Staging Area Permanent Easement Temporary Work Area Easement Reach 3 Reach 4 Reach 5







Restoration Feasibility Study



DATUM: NAD 1983 PROJECTION: STATE PLANE ZONE: TX-S 4205

Page 13 of 18


Private Beach \odot Access Approximate - Mean Low Tide Line Approximate Ling of Vegetation Beach Nourishment Public Beach Access Temporary Staging Area Permanent Easement Temporary Work Area Easement Reach 3 Reach 4 Reach 5







Restoration Feasibility Study



DATUM: NAD 1983 PROJECTION: STATE PLANE ZONE: TX-S 4205

2 September 2020

Page 14 of 18

Private Beach \odot Access Approximate - Mean Low Tide Line Approximate Ling of Vegetation Beach Nourishment Public Beach Access Temporary Staging Area Permanent Easement Temporary Work Area Easement Reach 3

Reach 5

Reach 4








Coastal Texas Protection and Restoration Feasibility Study

D, PROJE



DATUM: NAD 1983 PROJECTION: STATE PLANE ZONE: TX-S 4205 2 September 2020

Page 15 of 18

Private Beach \odot Access Approximate - Mean Low Tide Line Approximate Ling of Vegetation Beach Nourishment Public Beach Access Temporary Staging Area Permanent Easement Temporary Work Area Easement Reach 3 Reach 4 Reach 5

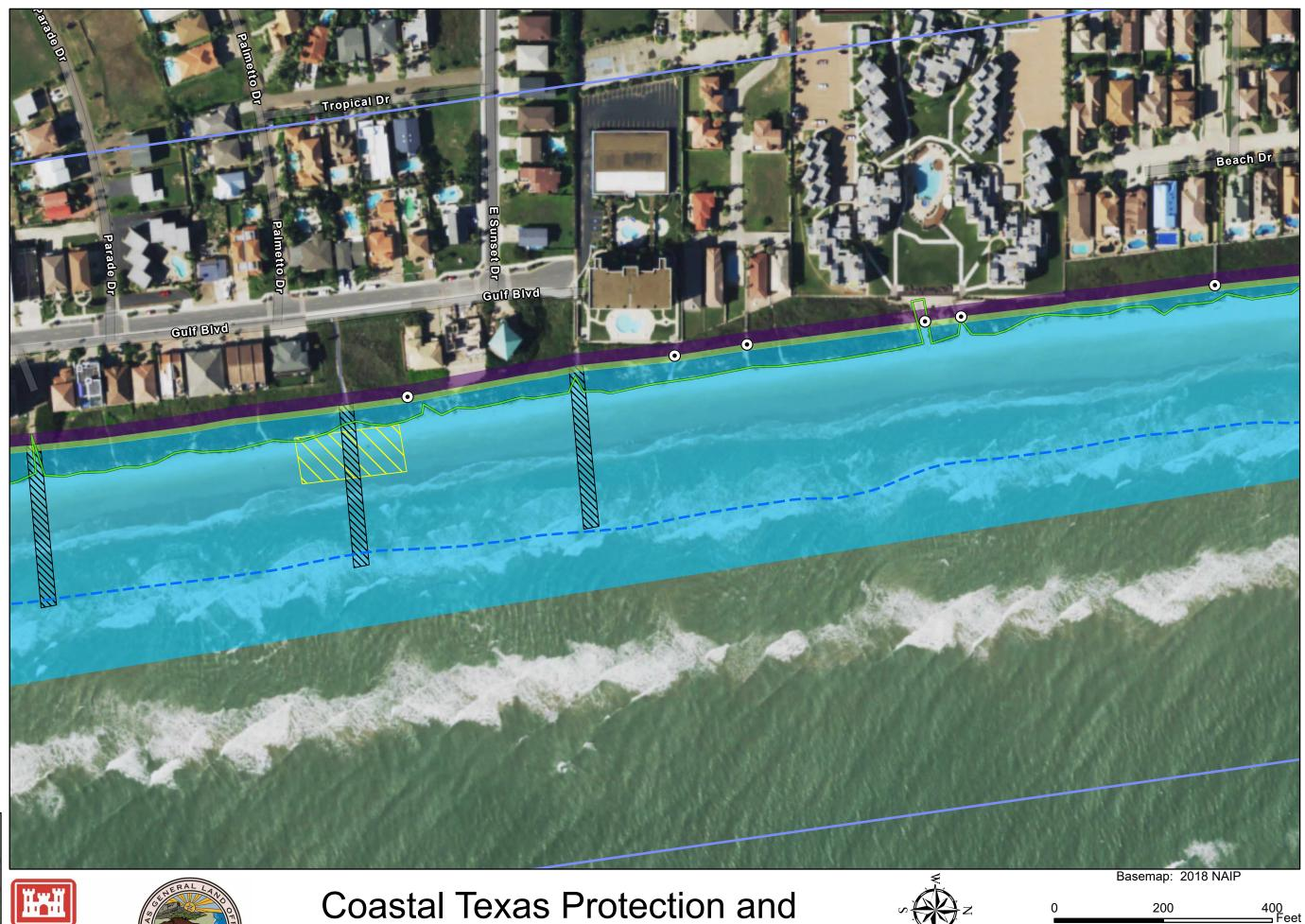






Coastal Texas Protection and Restoration Feasibility Study

Di PROJE 7



DATUM: NAD 1983 PROJECTION: STATE PLANE ZONE: TX-S 4205 2 September 2020

Page 16 of 18


Private Beach \odot Access Approximate - Mean Low Tide Line Approximate Ling of Vegetation Beach Nourishment Public Beach Access Temporary Staging Area Permanent Easement Temporary Work Area Easement Reach 3 Reach 4 Reach 5





Coastal Texas Protection and Restoration Feasibility Study

D/ PROJE 7



DATUM: NAD 1983 PROJECTION: STATE PLANE ZONE: TX-S 4205 2 September 2020

Page 17 of 18







Restoration Feasibility Study



DATUM: NAD 1983 PROJECTION: STATE PLANE ZONE: TX-S 4205

2 September 2020

Page 18 of 18