
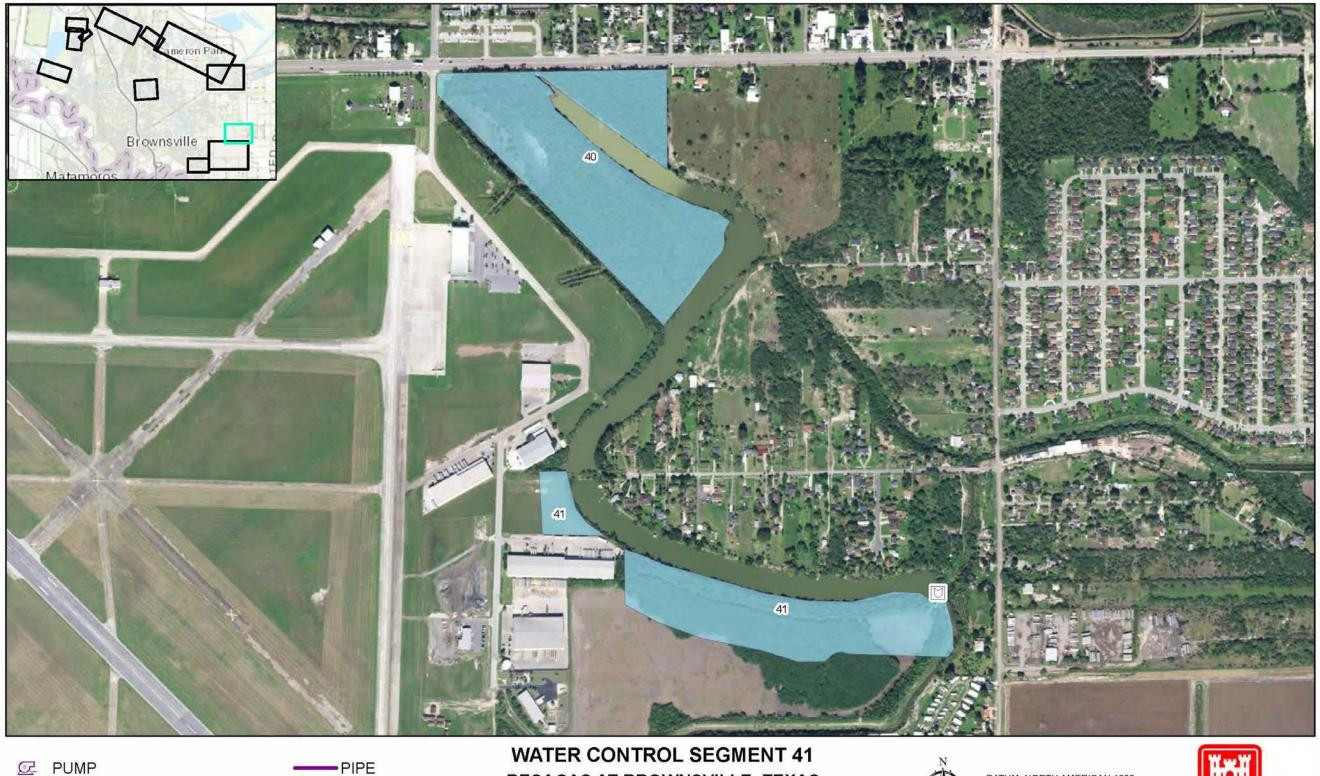
Design Drawings of Water Control Structures (12 drawings)







ALT. 5 MEASURES

99 SEGMENT NO.

M SLUICE GATE

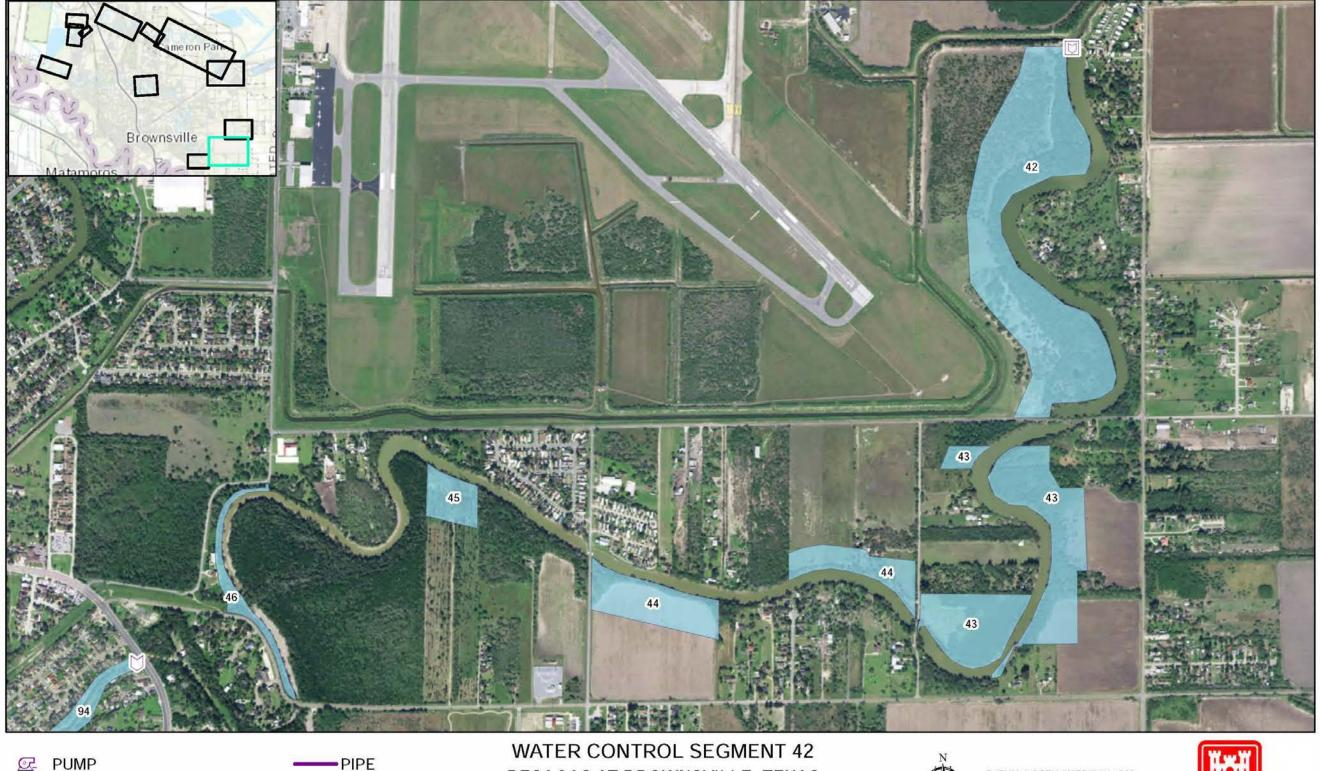
WATER CONTROL SEGMENT 41
RESACAS AT BROWNSVILLE, TEXAS
ECOSYSTEM RESTORATION AND
FEASIBILITY STUDY



DATUM: NORTH AMERICAN 1983 PROJECTION: STATE PLANE ZONE: 4205 TEXAS SOUTH

Sheet 1 of 12







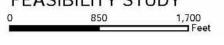
SLUICE GATE

WEIR

☑ WEIR IN EXISTING STRUCTURE

ALT. 5 MEASURES 99 SEGMENT NO.

WATER CONTROL SEGMENT 42 RESACAS AT BROWNSVILLE, TEXAS ECOSYSTEM RESTORATION AND FEASIBILITY STUDY



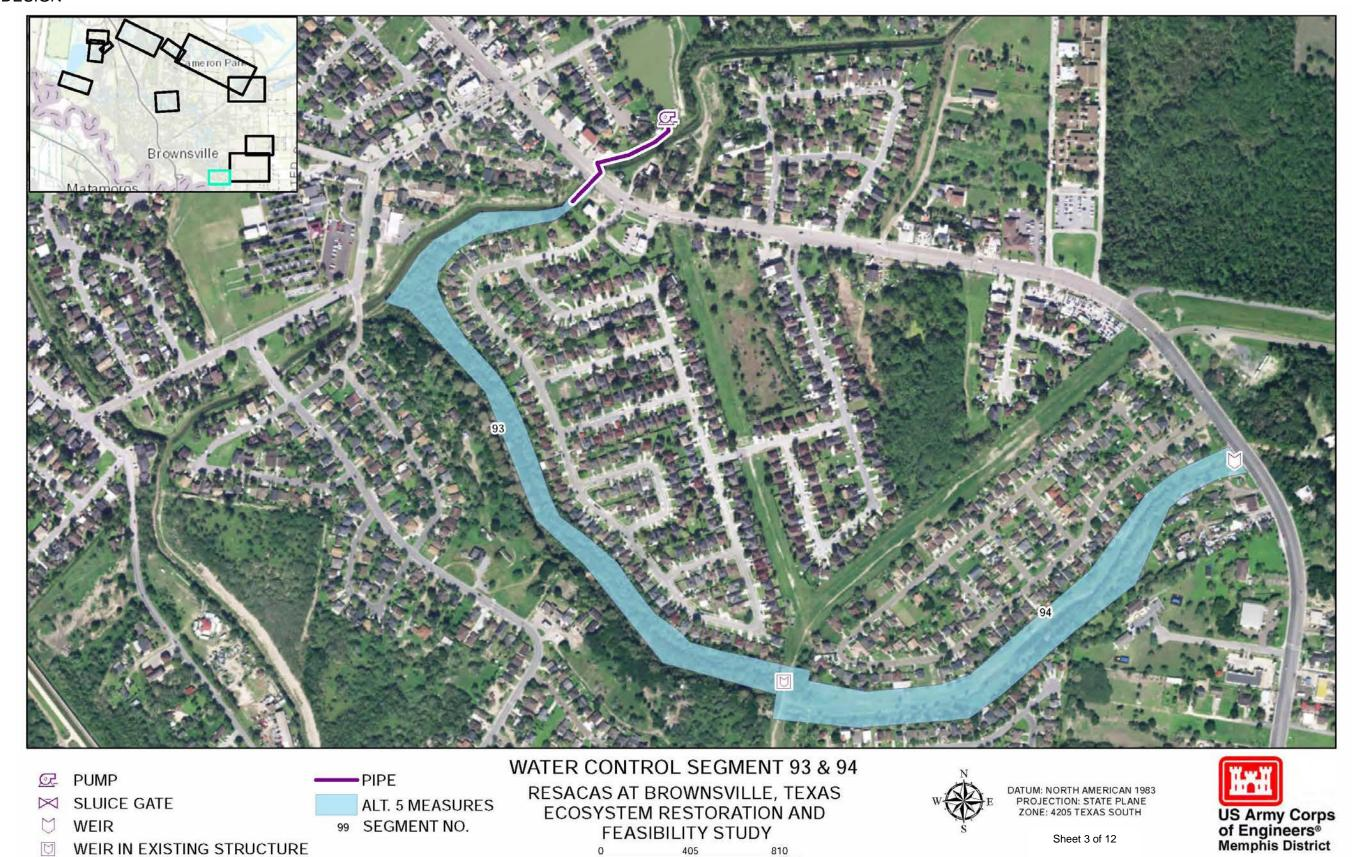


DATUM: NORTH AMERICAN 1983 PROJECTION: STATE PLANE ZONE: 4205 TEXAS SOUTH

Sheet 2 of 12



☑ WEIR IN EXISTING STRUCTURE



FEASIBILITY STUDY

Sheet 3 of 12



PUMP

✓ SLUICE GATE

Ŭ WEIR

—PIPE

ALT. 5 MEASURES
99 SEGMENT NO.

WATER CONTROL SEGMENT 59
RESACAS AT BROWNSVILLE, TEXAS
ECOSYSTEM RESTORATION AND
FEASIBILITY STUDY



DATUM: NORTH AMERICAN 1983 PROJECTION: STATE PLANE ZONE: 4205 TEXAS SOUTH



Page 4 of 12




SLUICE GATE

₩EIR

---PIPE

ALT. 5 MEASURES
99 SEGMENT NO.

WATER CONTROL SEGMENT 95 & 161
RESACAS AT BROWNSVILLE, TEXAS
ECOSYSTEM RESTORATION AND
FEASIBILITY STUDY





DATUM: NORTH AMERICAN 1983 PROJECTION: STATE PLANE ZONE: 4205 TEXAS SOUTH

Page 5 of 12






SLUICE GATE

Ŭ WEIR

—PIPE

ALT. 5 MEASURES
99 SEGMENT NO.

WATER CONTROL SEGMENT 99
RESACAS AT BROWNSVILLE, TEXAS
ECOSYSTEM RESTORATION AND
FEASIBILITY STUDY

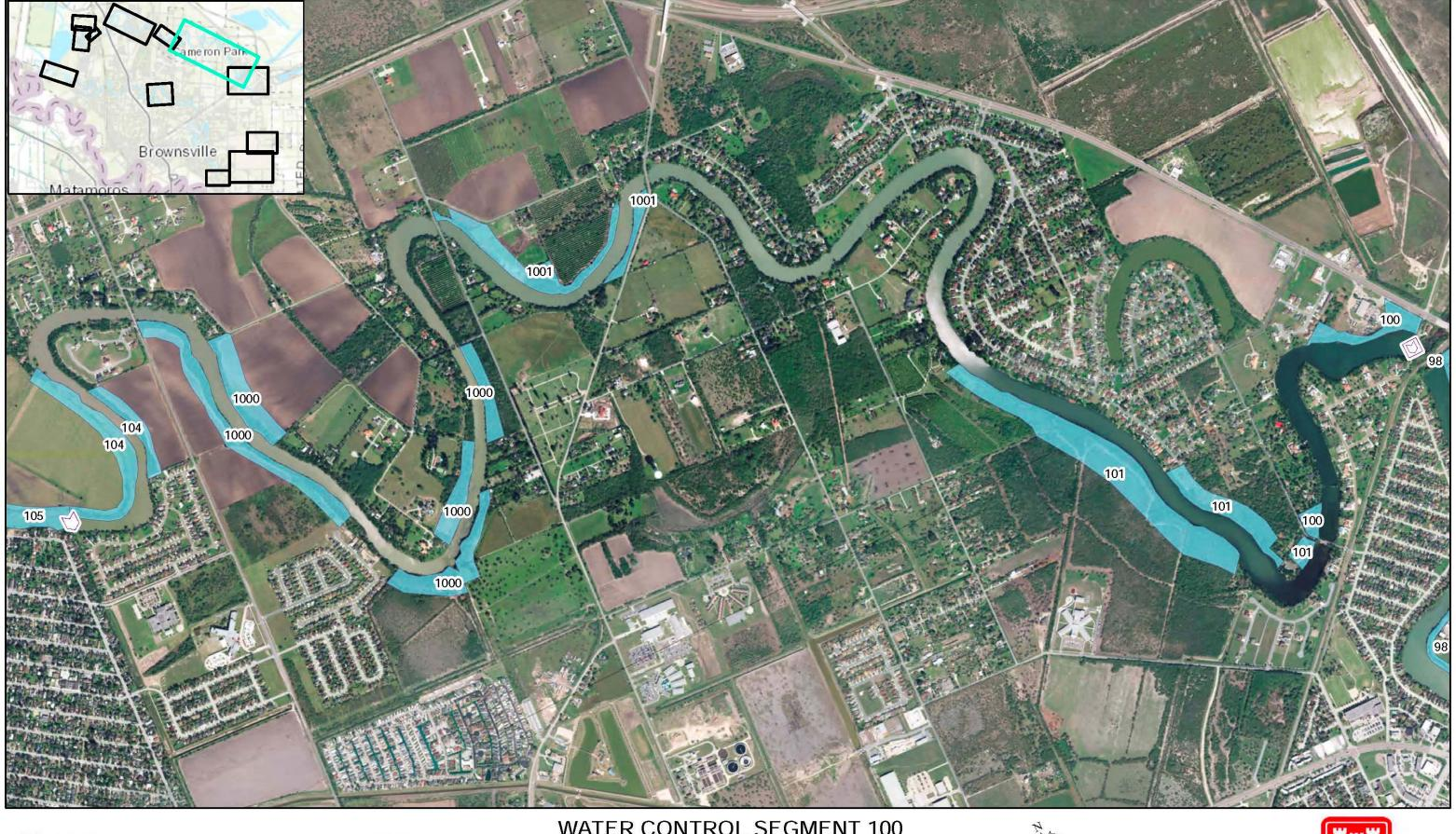


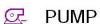


DATUM: NORTH AMERICAN 1983 PROJECTION: STATE PLANE ZONE: 4205 TEXAS SOUTH



Page 6 of 12





SLUICE GATE

₩EIR

PIPE

ALT. 5 MEASURES
99 SEGMENT NO.

WATER CONTROL SEGMENT 100
RESACAS AT BROWNSVILLE, TEXAS
ECOSYSTEM RESTORATION AND
FEASIBILITY STUDY

0 1,250 2,500



DATUM: NORTH AMERICAN 1983 PROJECTION: STATE PLANE ZONE: 4205 TEXAS SOUTH

Page 7 of 12

US Army Corps of Engineers® Memphis District



SLUICE GATE

₩EIR

---PIPE

ALT. 5 MEASURES
99 SEGMENT NO.

WATER CONTROL SEGMENT 105
RESACAS AT BROWNSVILLE, TEXAS
ECOSYSTEM RESTORATION AND
FEASIBILITY STUDY

0 362.5 725 F



DATUM: NORTH AMERICAN 1983 PROJECTION: STATE PLANE ZONE: 4205 TEXAS SOUTH

Page 8 of 12

US Army Corps of Engineers® Memphis District



SLUICE GATE

₩EIR

—PIPE

ALT. 5 MEASURES
99 SEGMENT NO.

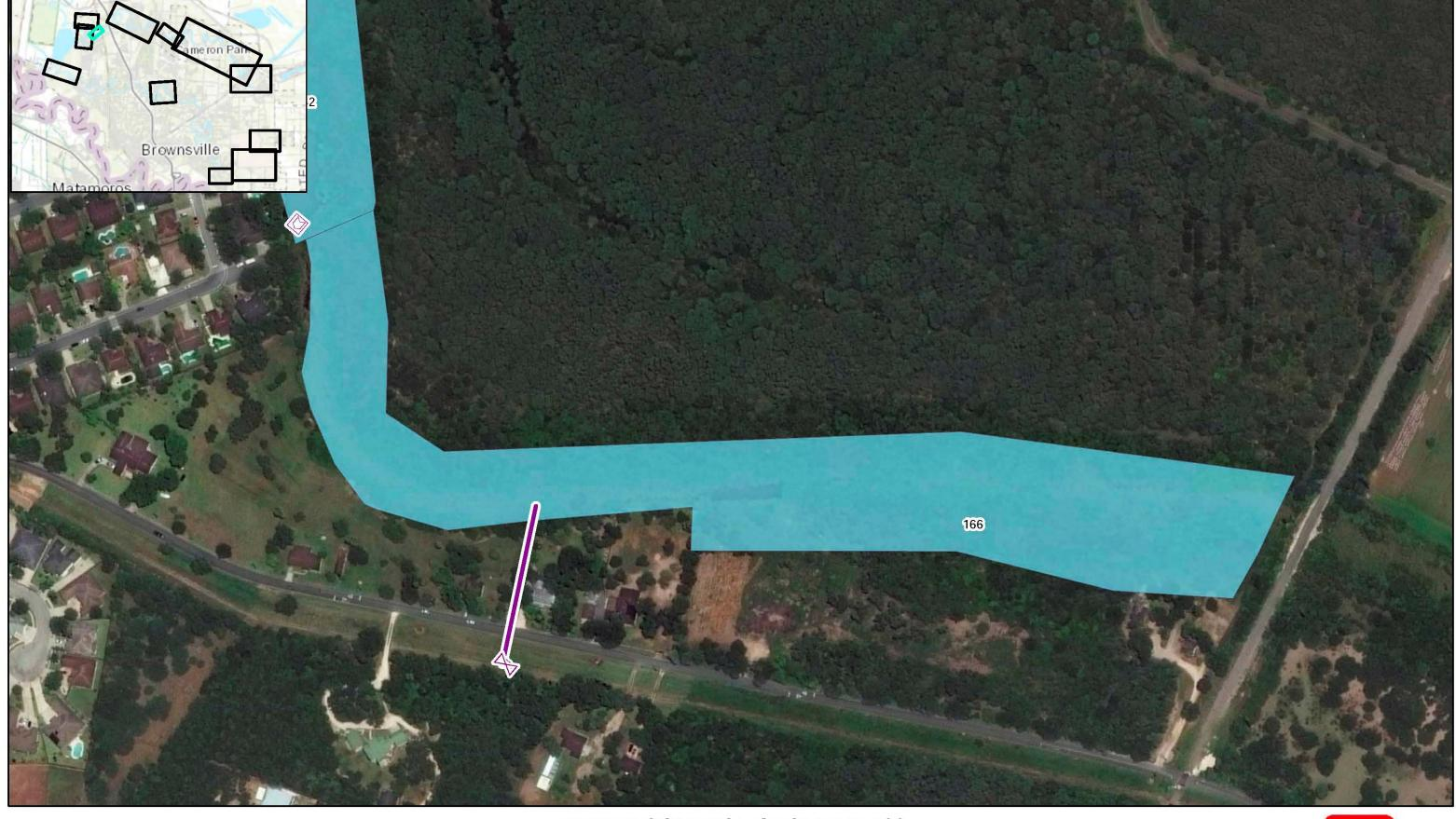
WATER CONTROL SEGMENT 109
RESACAS AT BROWNSVILLE, TEXAS
ECOSYSTEM RESTORATION AND
FEASIBILITY STUDY

0 700 1,400



DATUM: NORTH AMERICAN 1983 PROJECTION: STATE PLANE ZONE: 4205 TEXAS SOUTH US Army Corps of Engineers® Memphis District

Page 9 of 12



PUMP


SLUICE GATE

WEIR

---PIPE

ALT. 5 MEASURES
99 SEGMENT NO.

WATER CONTROL SEGMENT 166
RESACAS AT BROWNSVILLE, TEXAS
ECOSYSTEM RESTORATION AND
FEASIBILITY STUDY





DATUM: NORTH AMERICAN 1983 PROJECTION: STATE PLANE ZONE: 4205 TEXAS SOUTH

Page 10 of 12







SLUICE GATE

₩EIR



ALT. 5 MEASURES
99 SEGMENT NO.

WATER CONTROL SEGMENT 142
RESACAS AT BROWNSVILLE, TEXAS
ECOSYSTEM RESTORATION AND
FEASIBILITY STUDY

0 425 850



DATUM: NORTH AMERICAN 1983 PROJECTION: STATE PLANE ZONE: 4205 TEXAS SOUTH







SLUICE GATE

₩EIR

WEIR IN EXISTING STRUCTURE

---PIPE

ALT. 5 MEASURES
99 SEGMENT NO.

WATER CONTROL SEGMENT 116
RESACAS AT BROWNSVILLE, TEXAS
ECOSYSTEM RESTORATION AND
FEASIBILITY STUDY

0 395 790



DATUM: NORTH AMERICAN 1983 PROJECTION: STATE PLANE ZONE: 4205 TEXAS SOUTH

Page 12 of 12

