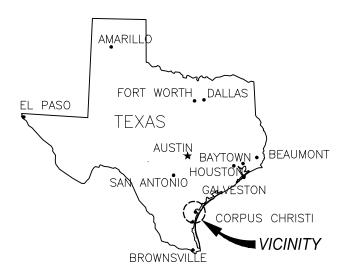


VICINITY MAP



AREA MAP

NOTES:
ADJACENT TO:CORPUS CHRISTI SHIP CHANNEL, INNER HARBOR VERTICAL DATUM: MLLW

HORIZONTAL DATUM: TXSPS NAD83 (NSRS2011)
ADJACENT PROPERTY OWNERS: PORT OF CORPUS CHRISTI,
MAGELLAN TERMINALS HOLDINGS LP AND THE FORDYCE
COMPANY.

LAT: N27.817425 LONG: W97.453589

PRELIMINARY - FOR PERMIT PURPOSES ONLY

DATE <u>1/17/2022</u>



LANIER & ASSOCIATES CONSULTING ENGINEERS

INCORPORATED

LA: EF-1120 TX: F-2981
NEW ORLEANS • BEAUMONT • CORPUS CHRISTI • HOUSTON

PORT OF CORPUS CHRISTI AUTHORITY NUECES COUNTY, TEXAS

FIRE BOAT DOCK
FLOATING DOCK FACILITY
COVER SHEET, VICINITY MAP & SHEET INDEX

DESIGN DLK
DRAWN WPA
CHECK RRM
JOB NO 12002

1 OF 11

SHEET No.

PORT OF CORPUS CHRISTI AUTHORITY
CORPUS CHRISTI
NUECES COUNTY, TEXAS

FIRE BOAT DOCK

FLOATING DOCK FACILITY

EXISTING SITE PLAN

DATE 1/17/2022

DESIGN.

DRAWN

CHECK

JOB NO_

SHEET No.

2 of 11

DLK

WPA

RRM

12002

J:\12000S\12002 POCCA FIRE BOAT DOCK\DRAWNGS\PERMIT\P-DWGS\12002 P2.DWG

LANIER & ASSOCIATES

CONSULTING ENGINEERS

INCORPORATED

NEW ORLEANS • BEAUMONT • CORPUS CHRISTI • HOUSTON

TX: F-2981

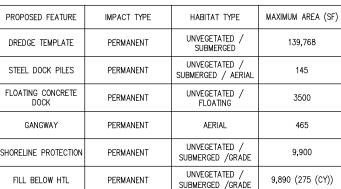
LA: EF-1120

EXISTING PIPELINE CROSSINGS

BASELINE OF FUTURE FEDERAL CHANNEL (CCSC)

(UNDER CONSTRUCTION)

DOCK\DRAWINGS\PERMIT\P-DWGS\12002 P3.DWG BOAT FIRE J: \12000S\12002 POCCA



2/28/2022

SOUTH TOE OF EXISTING FEDERAL CHANNEL

8

APPROXIMATE LIMITS

SHORELINE PROTECTION

OF PROPOSED

EXISTING ROCK RIPRAP SHORE PROTECTION

PORT OF CORPUS CHRISTI AUTHORITY
PROPUS CHRISTI
NUECES COUNTY, TEXAS

FIRE BOAT DOCK FLOATING DOCK FACILITY PROPOSED SITE PLAN

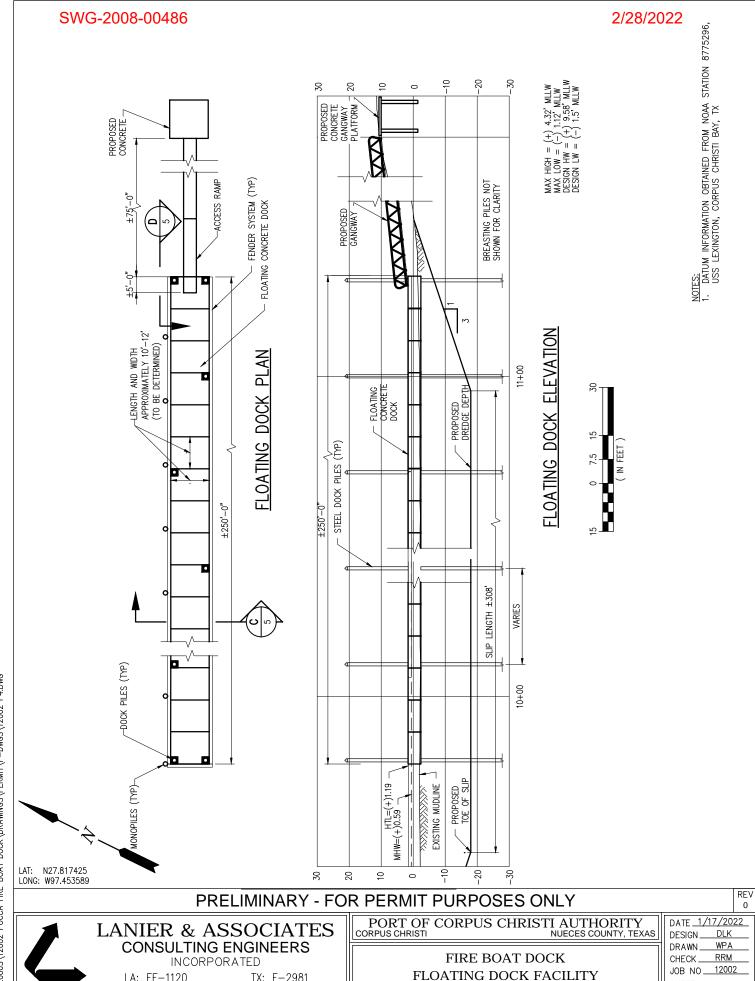
DATE 1/17/2022 DLK DESIGN. DRAWN WPA RRM CHECK 12002 JOB NO_ SHEET No.

11 **3** OF

SWG-2008-00486

LANIER & ASSOCIATES **CONSULTING ENGINEERS** INCORPORATED

LA: EF-1120 TX: F-2981 NEW ORLEANS • BEAUMONT • CORPUS CHRISTI • HOUSTON



J:\12000S\12002 POCCA FIRE BOAT DOCK\DRAWINGS\PERMIT\P-DWGS\12002 P4.DWG

LA: EF-1120

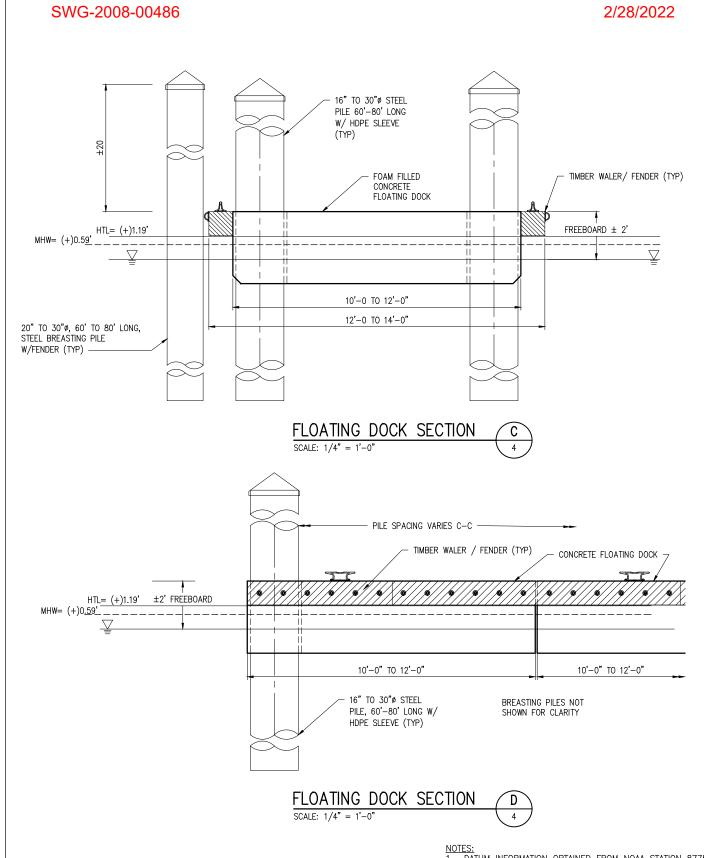
NEW ORLEANS • BEAUMONT • CORPUS CHRISTI • HOUSTON

TX: F-2981

SHEET No.

4 of 11

FLOATING DOCK PLAN AND ELEVATION



LAT: N27.817425 LONG: W97.453589 NOTES:

1. DATUM INFORMATION OBTAINED FROM NOAA STATION 8775296, USS LEXINGTON, CORPUS CHRISTI BAY, TX

PRELIMINARY - FOR PERMIT PURPOSES ONLY

LANIER & ASSOCIATES
CONSULTING ENGINEERS
INCORPORATED

PORT OF CORPUS CHRISTI AUTHORITY
CORPUS CHRISTI
NUECES COUNTY, TEXAS
FIRE BOAT DOCK

LA: EF-1120 TX: F-2981
NEW ORLEANS • BEAUMONT • CORPUS CHRISTI • HOUSTON

FIRE BOAT DOCK
FLOATING DOCK FACILITY
DOCK SECTIONS

DESIGN DLK
DRAWN WPA
CHECK RRM
JOB NO 12002
SHEET No.
5 OF 11

DATE 1/17/2022

REV

CHANNEL MAP PROVIDED BY USACE AND BASE MAP PROVIDED BY PORT OF CORPUS CHRISTI AUTHORITY (PCCA).

LAT: N27.817425 LONG: W97.453589

ADJACENT TO:CORPUS CHRISTI SHIP CHANNEL, INNER HARBOR

2/28/2022

- VERTICAL DATUM: MLLW
- HORIZONTAL DATUM: TXSPS NAD83 (NSRS2011)

PRELIMINARY - FOR PERMIT PURPOSES ONLY

DATE 1/17/2022 DLK

REV



LANIER & ASSOCIATES **CONSULTING ENGINEERS** INCORPORATED

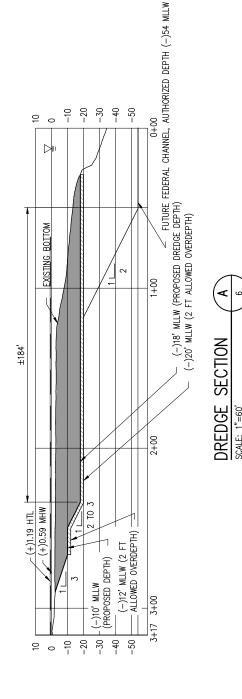
LA: EF-1120 TX: F-2981 NEW ORLEANS • BEAUMONT • CORPUS CHRISTI • HOUSTON

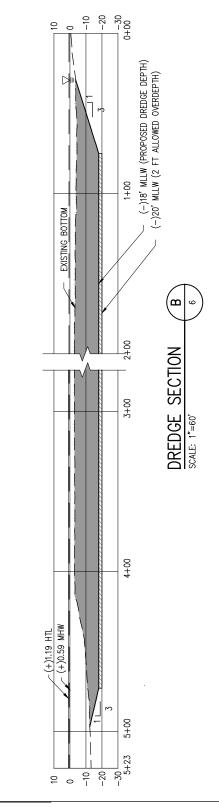
FIRE BOAT DOCK FLOATING DOCK FACILITY PROPOSED DREDGE PLAN

PORT OF CORPUS CHRISTI AUTHORITY CORPUS CHRISTI NUECES COUNTY, TEXAS

DESIGN. DRAWN WPA RRM CHECK 12002 JOB NO_ SHEET No.

> **6** OF 11





PRELIMINARY - FOR PERMIT PURPOSES ONLY

NOTES:

1. DATUM INFORMATION OBTAINED FROM NOAA STATION 8775296, USS LEXINGTON, CORPUS CHRISTI BAY, TX

2. VERTICAL DATUM: MLLW

3. HIGH TIDE LINE = (+)0.93; MEAN HIGH WATER = (+)0.59'



J:\12000S\12002 POCCA FIRE BOAT DOCK\DRAWINGS\PERMIT\P-DWGS\12002 P7.DWG

LANIER & ASSOCIATES CONSULTING ENGINEERS INCORPORATED

LA: EF-1120

TX: F-2981 NEW ORLEANS • BEAUMONT • CORPUS CHRISTI • HOUSTON

FIRE BOAT DOCK FLOATING DOCK FACILITY PROPOSED DREDGE SECTIONS

PORT OF CORPUS CHRISTI AUTHORITY
ORPUS CHRISTI
NUECES COUNTY, TEXAS

DATE 1/17/2022 DESIGN. DLK WPA DRAWN CHECK 12002 JOB NO_

SHEET No. **7** of 11

WPA

12002

11

DRAWN

CHECK

JOB NO_

SHEET No.

8 of

FIRE BOAT DOCK

FLOATING DOCK FACILITY

SHORELINE PROTECTION SECTION

J:\12000S\12002 POCCA FIRE BOAT DOCK\DRAWINGS\PERMIT\P-DWGS\12002 P8.DWG

INCORPORATED

NEW ORLEANS • BEAUMONT • CORPUS CHRISTI • HOUSTON

TX: F-2981

LA: EF-1120

SOUTH SHORE DMPA (CELL A) SOUTH SHORE DMPA (CELL B) HERBIE A. MAURER DMPA DMPA NO. 1 RINCON B WEST

MATCHLINE - SEE SHEET P10

DMPA NO.1

CHRISTI AUTHORITY (PCCA).

CHANNEL MAP PROVIDED BY USACE AND BASE MAP PROVIDED BY PORT OF CORPUS

NOTES:
1. VERTICAL DATUM: MLLW
2. HORIZONTAL DATUM: TXSPS NAD83 (NSRS2011)

PRELIMINARY - FOR PERMIT PURPOSES ONLY



LANIER & ASSOCIATES CONSULTING ENGINEERS INCORPORATED

LA: EF-1120

TX: F-2981

RINCON B WEST

MAURER DMPA

SOUTH SHORE DMPA (CELL A)

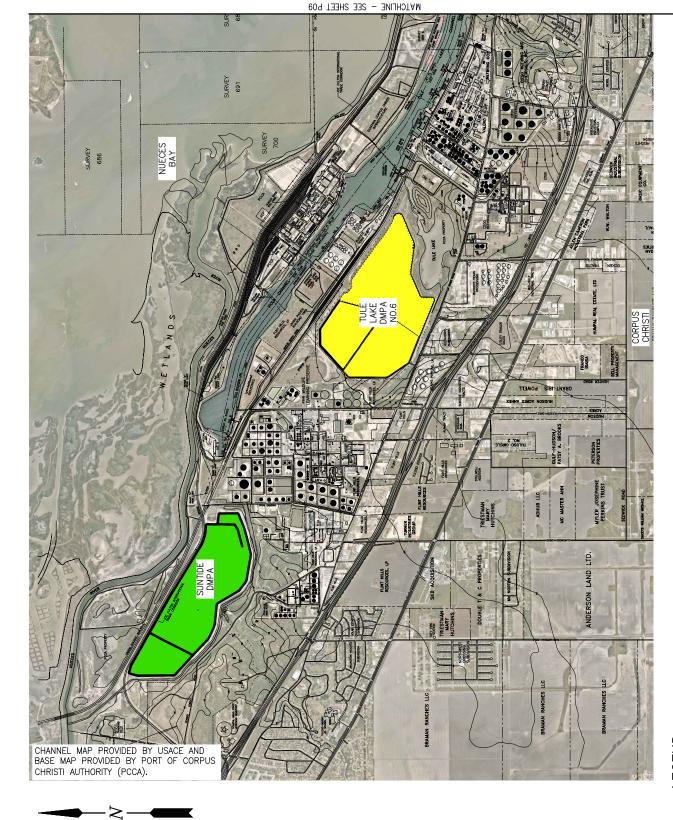
SOUTH SHORE DMPA (CELL B)

NEW ORLEANS • BEAUMONT • CORPUS CHRISTI • HOUSTON

PORT OF CORPUS CHRISTI AUTHORITY
DRPUS CHRISTI
NUECES COUNTY, TEXAS

FIRE BOAT DOCK FLOATING DOCK FACILITY PERMITTED DMPA LOCATIONS 1 OF 3 DATE 1/17/2022 DLK DESIGN. DRAWN WPA CHECK. 12002 JOB NO_

SHEET No. 09 OF 11



PRELIMINARY - FOR PERMIT PURPOSES ONLY

PORT OF CORPUS CHRISTI AUTHORITY
ORPUS CHRISTI
NUECES COUNTY, TEXAS

FIRE BOAT DOCK FLOATING DOCK FACILITY PERMITTED DMPA LOCATIONS 2 OF 3 DATE 1/17/2022 DLK DESIGN. DRAWN WPA CHECK 12002 JOB NO_ SHEET No.

10 of 11



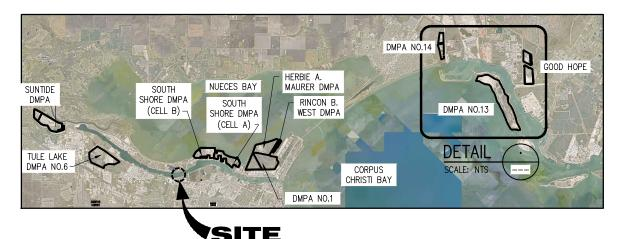
J:\12000S\12002 POCCA FIRE BOAT DOCK\DRAWINGS\PERMIT\P-DWGS\12002 P10.DWG

LANIER & ASSOCIATES CONSULTING ENGINEERS INCORPORATED

LA: EF-1120 TX: F-2981

NEW ORLEANS • BEAUMONT • CORPUS CHRISTI • HOUSTON

2/28/2022 SWG-2008-00486





DETAIL DMPA LOCATION MAP SCALE: NTS

PRELIMINARY - FOR PERMIT PURPOSES ONLY



LANIER & ASSOCIATES **CONSULTING ENGINEERS INCORPORATED**

LA: EF-1120

TX: F-2981

NEW ORLEANS • BEAUMONT • CORPUS CHRISTI • HOUSTON

PORT OF CORPUS CHRISTI AUTHORITY
ORPUS CHRISTI
NUECES COUNTY, TEXAS

FIRE BOAT DOCK FLOATING DOCK FACILITY PERMITTED DMPA LOCATIONS 3 OF 3 DATE 1/17/2022 DLK DESIGN_ WPA DRAWN CHECK. 12002 JOB NO_

11 OF 11

SHEET No.